VISITOR INFORMATION





WELCOME

We are looking forward to your visit! Here are details and materials to help you better understand what to expect.

GETTING HERE

Pantex is located approximately 20 miles east of the Rick Husband Amarillo International Airport.

See Driving Directions

Our address is: FM 2373 & Hwy 60 Amarillo, TX 79120

PARKING

Visitors park and enter on the east side of Building 16-12.

See Parking Map

SECURITY

Please be aware that all visitors **must** be U.S. citizens and present valid ID. If visitors are from Illinois, Minnesota, Missouri, New Mexico, or Washington, they must present a second form of ID: military ID, a U.S. passport or other photo ID issued by a local or state government entity. If second form of ID is not available, the individual must either be denied entry or escorted by someone at all times. More information can be found at:

dhs.gov/real-id-public-faqs

Please note that electronics capable of transmission are NOT allowed at the Pantex Plant.

HOTELS & RESTAURANTS

Amarillo offers many choices for lodging and dining during your stay. Check out <u>visitamarillo.com</u> for a hotel listing and restaurant guide. Hotels include the Marriott Fairfield, the Courtyard Marriott, the Residence Inn, the Fairfield Suites, the Homewood Suites, the Holiday Inn West, and the Hampton Inns. Check the website for their proximity to the airport. Most hotels are 30 minutes from Pantex.

See Amarillo Area Map

Restaurants include:

- 1000 Degrees Neapolitan Pizzeria
- 575 Pizzeria
- Abuelo's
- Aspen Creek Grill
- Bubba's
- Coyote Bluff Cafe
- Crazy Larry's Pit Bar-B-Que
- Delvin's
- Dyer's Bar-B-Que
- Fire Slice Pizzeria
- Fuzzy's Taco Shop
- Hoffbrau Steaks
- House Divided
- Joe Taco Mexi-Cafe
- Jorge's Tacos Garcia
- Leal's Mexican Restaurant
- Longhorn Steakhouse
- Macaroni Joes Pasta House
- Napolis
- OHMS Cafe and Bar
- Palio's Pizza Cafe
- Pescaraz
- The Plaza Restaurant
- Rib Crib
- Sharkys Burrito Company
- Spicy Mike's
- Torchy's Tacos



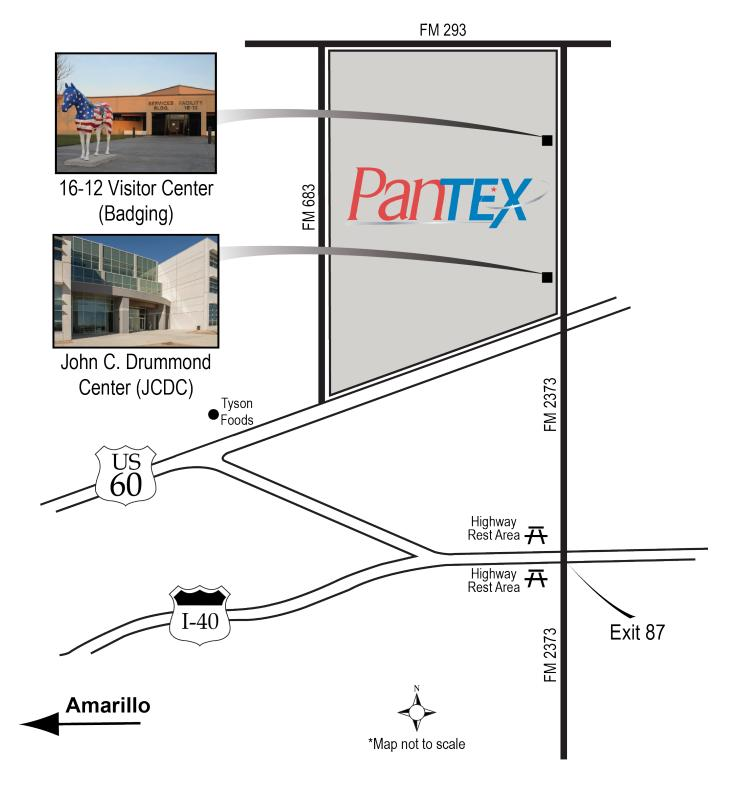
DRIVING DIRECTIONS FROM AMARILLO

Take I-40 East to FM 2373 (Exit 87).

After exiting I-40, bear left to a stop sign. Turn left on to FM 2373.

Go approximately 6 miles on FM 2373 - pass over US Highway 60 - Pantex is on the left.

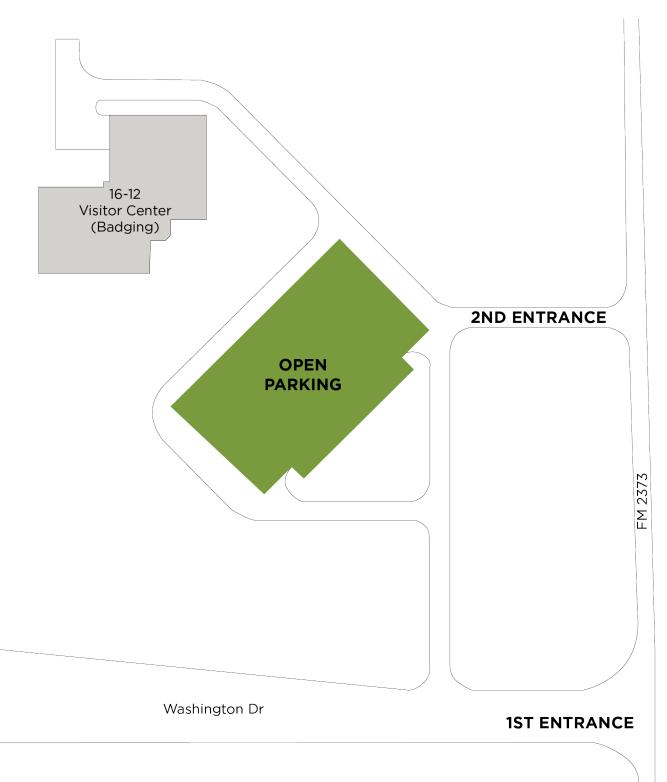
- a) Take the second entrance and park at Building 16-12 Visitor Center for badging.
- b) Meet your POC at the John C. Drummond Center (JCDC).



PARKING MAP



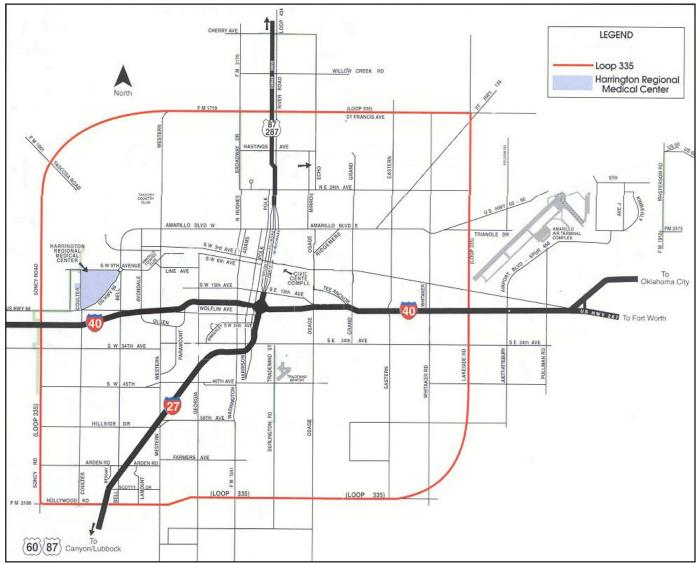
Take the second entrance and park at Building 16-12 Services Facility. It is open parking except for state handicap and government vehicle spots.



AMARILLO AREA MAP



Pantex is located to the east toward Oklahoma City.



Map courtesy of Amarillo Convention & Visitor Council.